### Museum Road

Museum Road is a nickname for the 1.2 km road that runs north-south. connecting Hvogo Prefectural Museum of Art and Kobe Oii Zoo. The area features many public artworks, which have become part of the townscape. Going down the slope, you will come to the sea. When you come near the glass-walled BB Plaza Museum of Art, you can see "Mikaeru" the frog on the roof of the Hyogo Prefectural Museum of Art.



2 A colorful station Hanshin Railway Iwaya Station

Hanshin Railway Iwaya Station is a colorful

building painted green and yellow, the

colors of Mikaeru on the roof of the

Prefectural Museum of Art.

The appearance of the monument changes depending on the viewing angle. It represents the diverse world views that emerge as you experience the works of art around the Museum Road and the atmosphere there.

Masahiro Eimoto 2018



(3) Minume Shrine

In the old days, this shrine faced the sea. During the autumn festival in October, a large chinowa (a ring made of straw) is set up in the precincts.



This furniture art features a bucket once used at the Kobe Steel Iwaya Plant. which was originally located on this site. There are also "Bulb go," "Seed go," and "Pollen

Spore go Chyu Enoki 1999



This giant object looks as if it is lumbering along the sidewalk. The peas at its feet are the bench.

PEASE CRACKER Noboru Tsubaki 2014



6 Hard workers at the port HAT Kobe Nadanohama

This is a port where barges, which have become less common in Kobe, come and go. You cannot help but cheer on seeing a small tugboat patiently pulling a big barge.



## To Hyogo Prefectural Museum of Art

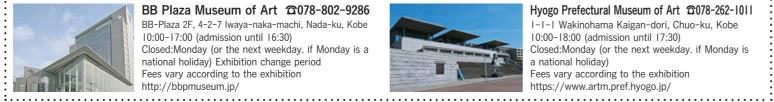
The Hyogo Prefectural Museum of Art at the southern end of the Museum Road is one of the largest museums in western Japan, and was designed by architect Tadao Ando. There are plenty of photogenic spots, including corridors and terraces. The view of the port from the Grand Staircase facing the sea is exceptional.



7 Rooftop of the Hyogo Prefectural Museum of Art

Gazing down at us from the rooftop of the Prefectural Museum of Art is a giant frog. It is hidden when the weather is bad.

Kobe Frog Florentijn Hofman 2011




Under the Grand Staircase

popular photo location.

## BB Plaza Museum of Art 2078-802-9286

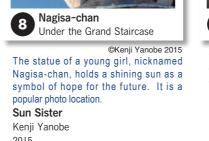




Cut-out sky and sea Wind Deck

The sky and sea are cut out in the silhouette of the buildings. Looking closely, you can see giraffe-like gantry cranes in the distance.

Hyogo Prefectural Museum of Art 2078-262-1011 -I-I Wakinohama Kaigan-dori, Chuo-ku, Kobe 10:00-18:00 (admission until 17:30) Closed:Monday (or the next weekday, if Monday is a national holiday) Fees vary according to the exhibition https://www.artm.pref.hyogo.jp/



Kenii Yanobe 2015

#### BB-Plaza 2F, 4-2-7 Iwava-naka-machi, Nada-ku, Kobe 10:00-17:00 (admission until 16:30) Closed:Monday (or the next weekday, if Monday is a national holiday) Exhibition change period Fees vary according to the exhibition http://bbpmuseum.jp/



The art installation featuring a giant apple was created by Tadao Ando, who designed the Prefectural Museum of Art.



## Walk along the seaside in HAT Kobe Nagisa Park

Nagisa Park, stretching east to west along the sea, is a place where people can jog, walk, or just relax and gaze out at the sea, spending their time as they please. There are many public artworks in the park.



A family in Nagisa Park HAT Kobe Nagisa Park

Ether (family)/©Kohei Nawa The sculpture was made by creating 3D

models of each phase of water drops falling and spreading on the ground, and then inverting and stacking them. It could look like a family of aliens taking a walk in the park.

Ether (family) Kohei Nawa 2021



**Toy-like benches** HAT Kobe Nagisa Park

A fun bench-shaped artwork that looks as if it popped out of a child's drawing. The clock hands point to 5:46, the time when the Great Hanshin-Awaji Earthquake occurred

Yume/Kizuna (Dream/Bonds) Sadamasa Motonaga, Etsuko Nakatsuji

## Walk along the former Rinko Line to JR Nada Station

The Kobe Rinko Line was a section of railway line that opened in 1907, branching off of the Tokaido Main Line to Kobeko Station. The train track has been converted into a promenade.

16 Shokai Overpass

collage work.

Former Kobe Rinko Line Promenade



A railroad track here! Former Kobe Rinko Line Promenade


The track used on the Rinko Line remains; it seems as if you are on a local train line somewhere far away.



HAT Kobe Nagisa Park ©Atsuhiko Misawa

This is a bronze sculpture of a giant bear staring at the mountains. Looking closely at its face, you can see that the right eye is green and the left eye is blue. They reflect the green of Mt. Rokko and the blue of the sea.

Animal 2021-01-B (KOBE Bear) Atsuhiko Misawa 2021



The feel of the steelworks HAT Kobe Wakinohama

A reddish-brown iron artwork. A Kawasaki Steel plant was located here.

# **MUSEUM ROAD PHOTO WALK GUIDE MAP**

Museum Road Photo Walk Guide - Feel the Sea, Mountains and Art

